

Long Branch – Garland Neighborhood Park Improvement Project

COMMUNITY MEETING

September 21, 2021



If you want to listen in **Spanish**, click on the interpretation icon at the bottom of your screen.



MEETING LOGISTICS:

This presentation is being recorded and will be available to review after the meeting at :

http://mcp-events.org/longbranchgarlandmtg

And at the project web site:

http://mcp-events.org/longbranchgarlandproject

PROJECT WEBSITE AND

OPEN TOWN HALL SURVEY:

PROJECT INFORMATION:

http://mcp-events.org/longbranchgarlandproject

PROJECT MANAGER:

Christie Ciabotti

Christie.Ciabotti@MontgomeryParks.org

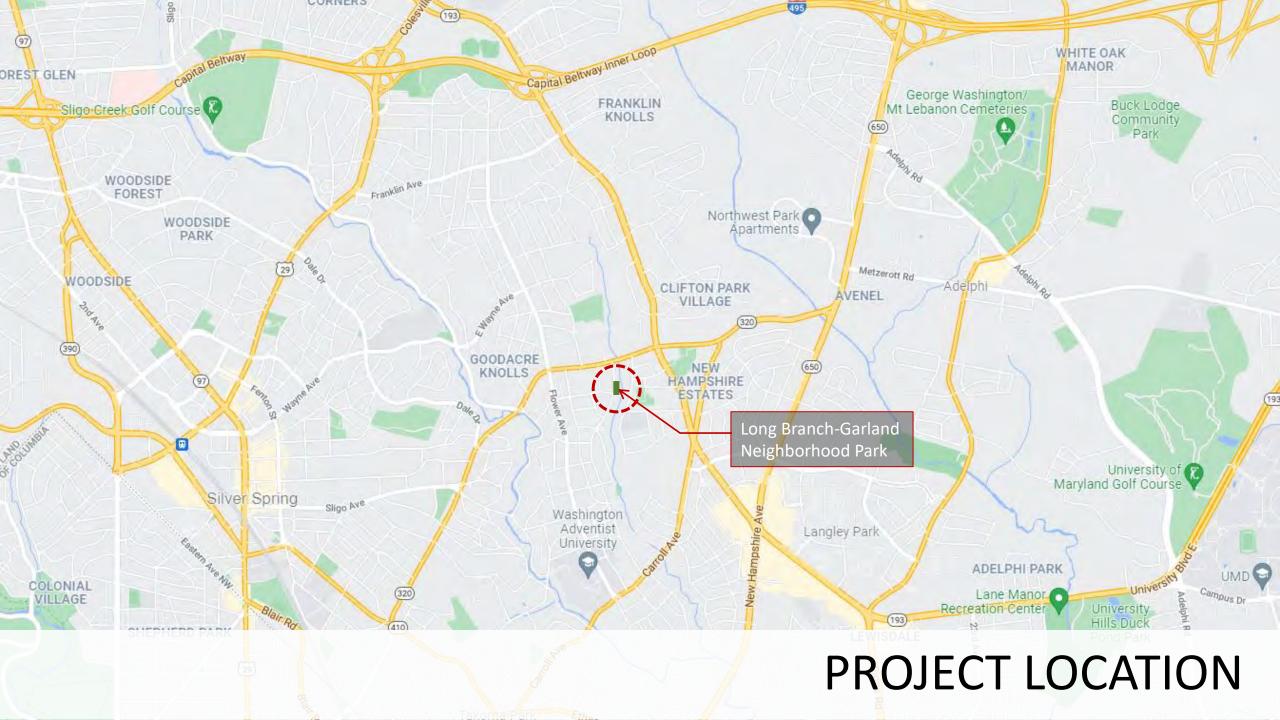
301-650-4365

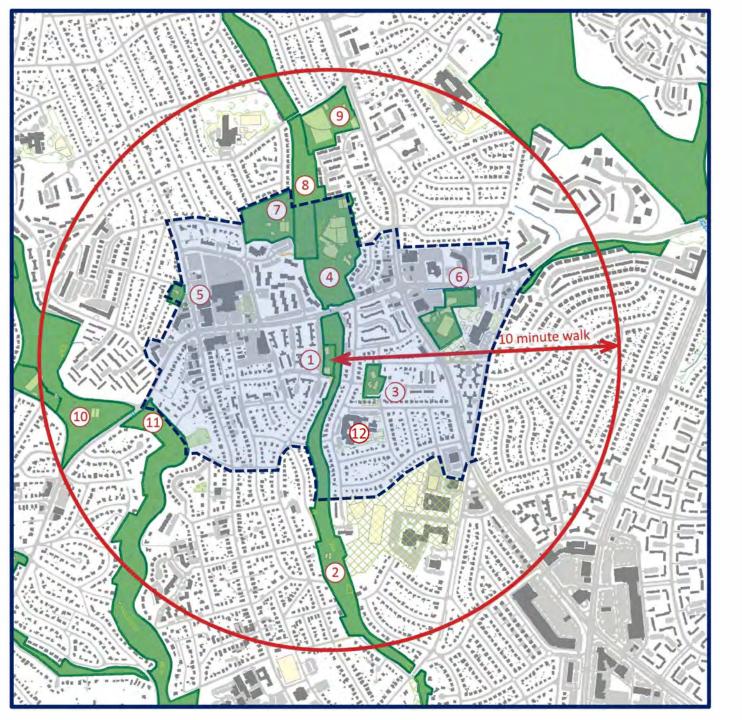
AGENDA:

- 1. Project Introduction
- 2. Planning Guidance
- 3. Existing Conditions
- 4. Park Program and Concept Plans
- 5. Next Steps
- 6. Discussion



PROJECT INTRODUCTION





- 1. Long Branch-Garland Neighborhood Park
- 2. Long Branch SVU 1
- 3. Seek Lane Neighborhood Park
- 4. Long Branch Local Park
- 5. Long Branch Town Center and Flower Ave. Urban Park
- 6. New Hampshire Estates Local Park
- 7. Long Branch Arliss Neighborhood Park
- 8. Long Branch SVU 2
- 9. Long Branch Wayne Local Park
- 10. Sligo Creek SVU 2
- 11. Sligo Creek SVU 1
- 12. Rolling Terrace Elementary School

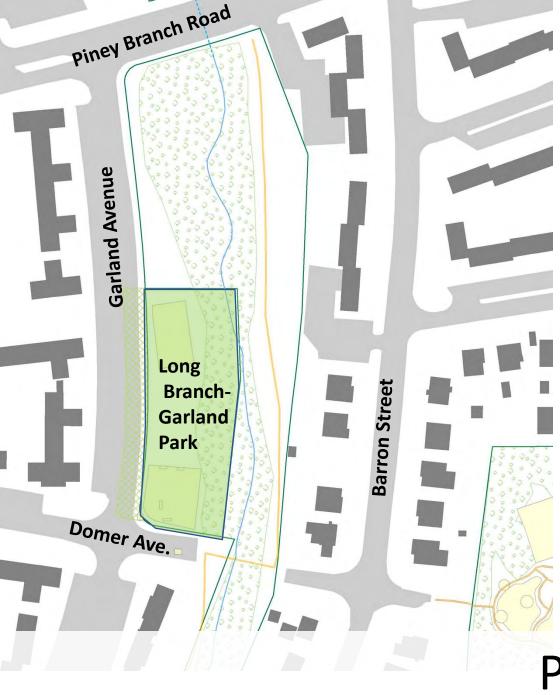
PROJECT CONTEXT



- 1. Long Branch Trail
- 2. Rolling Terrace Elementary
- 3. Planned purple line and purple line stations

KEY NEIGHBORHOOD CONNECTIONS





LONG BRANCH SECTOR PLAN RECOMMENDATIONS:

- 1. Widen the Domer Avenue Bridge
- 2. Establish a loop trail along both sides of the stream valley on Garland Ave, the Domer Ave, Barron Street, and Piney Branch Road.

PARK-SPECIFIC RECOMMENDATIONS:

- 1. Add court soccer
- 2. Add multi-generational play elements
- 3. Incorporate public art
- 4. Shared-use path along Garland Ave.
- 5. Narrow Garland to expand parkland


PLANNING RECOMMENDATIONS



EXISTING CONDITIONS



DOMER AVE EXISTING CONDITIONS





BRIDGE EXISTING CONDITIONS









EXISTING CONDITIONS PLAYGROUND










EXISTING CONDITIONS LAWN AND COURT



DESIGN PRIORITIES AND CONCEPT PLAN





- Expand Park Across Domer Ave.
- New Trailhead Near Bridge

New, Wider Bridge

DESIGN PRIORITIES – Domer Ave. and Bridge





Upgrade Playground

- Improve Existing Park Elements
- Add New Amenities
- Improve Accessibility

DESIGN PRIORITIES —Playground and Park



LONG BRANCH-GARLAND CONCEPT PLAN



COMMUNITY LAWN



TRAILHEAD



SPORT COURT and LARGE LAWN



PLAYGROUND



Detailed Design and Permitting 2021-2022



Construction Complete 2023

NEXT STEPS AND TIMELINE



DISCUSSION

THANK YOU!

PROJECT WEBSITE AND
 OPEN TOWN HALL SURVEY:
 http://mcp-events.org/longbranchproject

PROJECT MANAGER:
 Christie Ciabotti
 Christie.Ciabotti@MontgomeryParks.org
 301-650-4365

