Montgomery Parks Cemetery Briefing for the Planning Board

Jamie Ferguson, Sr. Historian

Cassandra Michaud, Archaeologist/Cultural Resources Planner

Cultural Resources Stewardship Section, Park Planning & Stewardship Division


July 21, 2022



Cultural Resources Cemetery Program


*Montgomery Parks promotes stewardship of these important cultural resources through:

- Research and Documentation
- Preservation
- Management
- Community/Family access



Unmarked and "Lost" Cemeteries

- Many burial sites have little or no above ground markers, headstones, or other traces and have become heavily overgrown
- Archival research, oral tradition, and archaeology are necessary to uncover these unmarked cemeteries.
- Cemetery locations also come to Park's attention through:
 - Historic Preservation Office
 - Public Inquires/Tips
 - Researching Internal Documents



Overview of Cemeteries on Parkland

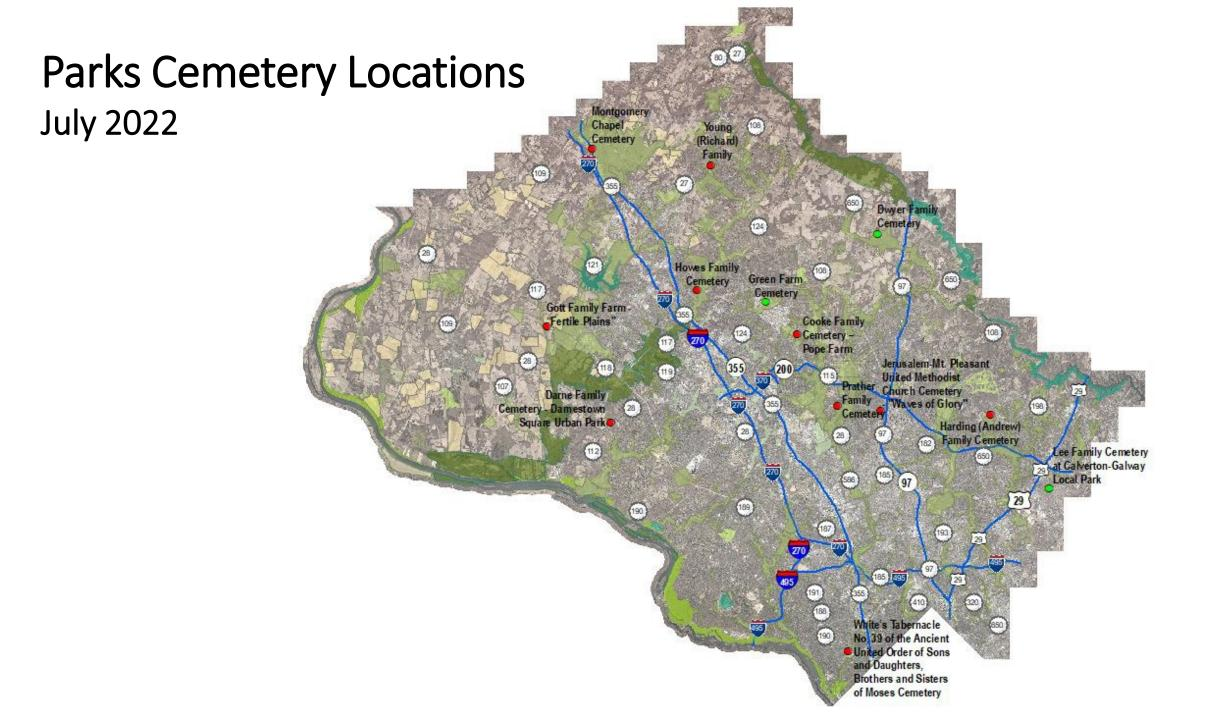
- *13 known cemeteries on Parkland
- *1 cemetery partially on Parkland managed by others
- *5 cemeteries actively under research to define locations
- * Interpretive Signage
- 2 installed
- 3 currently in development
- 9 additionally funded

*Managing internal GIS/EAM cemetery data Cemetery Conditions Assessment



Montgomery Parks Cemeteries – July 2022

Cemetery Name	Park Name	Managed by M-NCPPC	Year Range of Known Burials	Tombstones Present (Quantity)	Interpretive Signage Present (Quantity)	Type of Cemetery
Darne (Darnestown) Cemetery	Darnestown Heritage Park	Yes	19 th century	No	Yes (1 of 3 is focused on the cemetery)	Community
Harding (Andrew) Family Cemetery	Cloverly Local Park	Yes	1882-1907	Yes (2)	1 in Development	European American, Family
Lee (Sarah) Family Cemetery	Calverton-Galway Local Park	Yes	1865-1957 (at latest)	No	2 in Development	African American, Family
Montgomery Chapel Cemetery	Little Bennett Regional Park	Yes	1883-1968	Yes (at least 38)	1 in Development	African American, Religious
Prather Family Cemetery	Rock Creek Regional Park	Yes	1805-1860	Yes (at least 10)	1 in Development	European American, Family
Cooke Family Cemetery	Pope Farm Nursery	Yes	1804-1904	Yes (at least 35)	1 in Development	European American, Family
Young (Richard) Family Cemetery	Magruder Branch SVU #2	Yes	1871-1880	Yes (3)	1 in Development	European American, Family
Dwyer (James) Family Cemetery	Rachel Carson Conservation Park	Yes	Ca. 1862-1889	No	Νο	Family
River Road Moses Cemetery	Willett Branch Greenway	Yes	1911-1958 (potentially earlier)	No	No	African American, Benevolent Society
Howes Family Cemetery	Great Seneca Stream Valley Park	Yes – potentially 2 separate burial sites	Unknown at this time	N/A	No	European American, Family
Browning Family Cemetery	Little Bennett Regional Park	Yes	1830-1870	Yes (6)	No	European American, Family
Gott Family Cemetery	Hoyles Mill Conservation Park	Yes	1812-1871	Yes (4)	No	European American, Family
Green Farm Cemetery	Lois Y. Green Conservation Park	Yes	Possibly pre-1864	No	No	African American
Jerusalem-Mount Pleasant A.M.E. Church Cemetery	Norbeck-Muncaster Mill Neighborhood Park	No – owned managed by trustees of the Jerusalem-Mt. Pleasant UMC	1893-1962	Yes (about 50)	No	African American, Religious and/or Benevolent Society



Cemetery Data Management

- Burial Sites GIS layer
- Cemetery Inventory

- Project Review
- EAM/Maintenance

Cemetery Care Process

- Removing dead trees, invasives, trash, and any vegetation overgrowth
- Conditions Assessment
- Complete preservation recommendations
- Working with descendants and community stakeholders on interpretation and memorialization
- Staff Education attending relevant conferences and workshops



"The Social Contract"

A graveyard is an old agreement made between the living and the living who have died that says we keep their names and dates alive.

Cleaning Up Burial Sites

- Increase Awareness and Accessibility
- Decrease Liability
- Property Delineation

Jerusalem- Mt. Pleasant Church Cemetery (Norbeck-Muncaster Mill Neighborhood Park)





Prather Cemetery (Meadowside, Rock Creek Regional Park)





2022 Cemetery Conditions Assessment




- Compile information on Parks cemeteries
- Conduct staff workshops
- Provide cemetery management recommendations



Signage

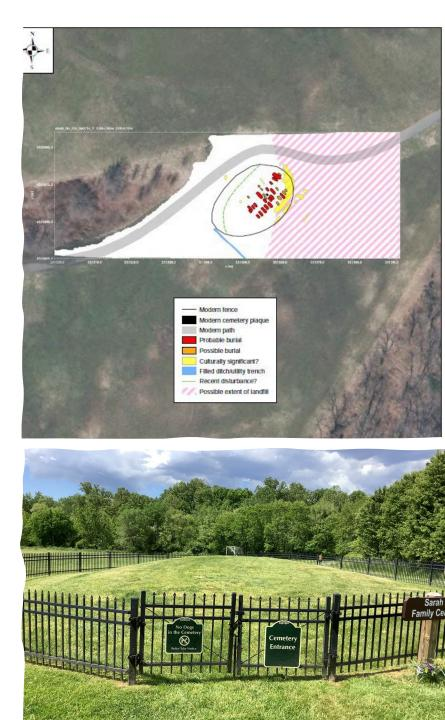
- Operation
- Interpretive





Case Study: Sarah Lee Cemetery, Calverton-Galway Local Park

- Historical Research
- Fairland Master Plan and Documentary
- Archaeological Assessment Report
- GPR and Magnetometry
- Cut and fill analysis
- Family meetings and oral histories
- Interpretive signage





Thank you!